

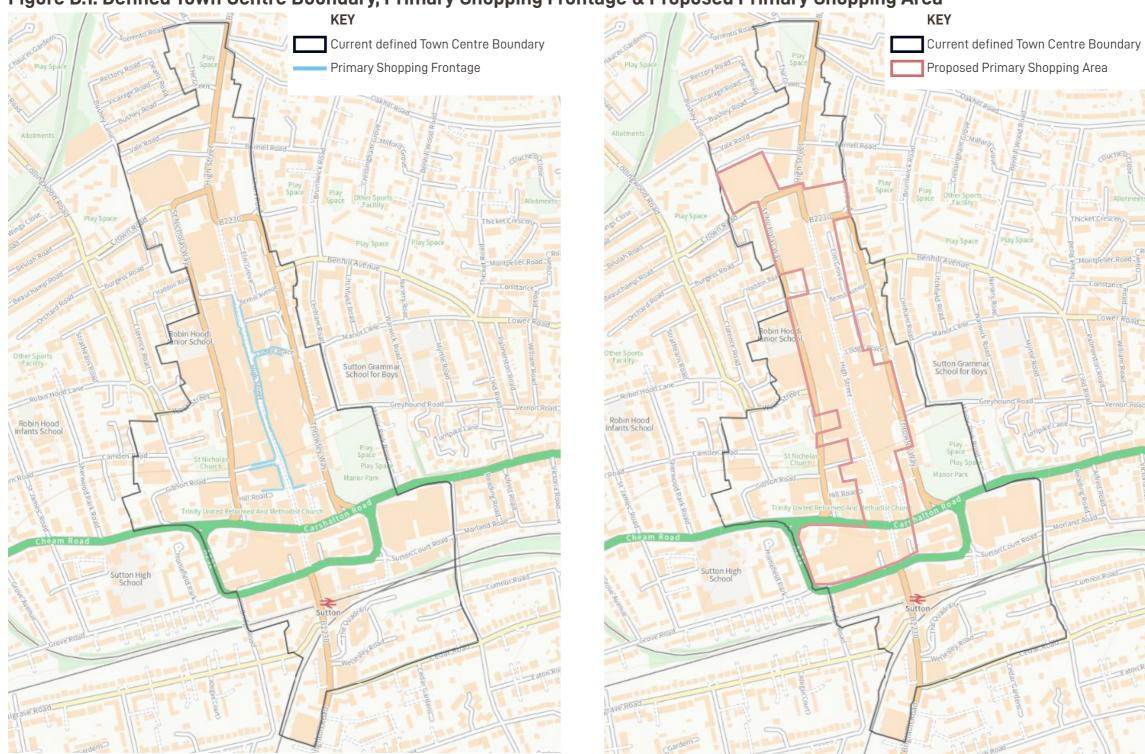
Volume D:

Town Centre & Primary Shopping Area Recommendations



Sutton Town Centre

Figure D.1: Defined Town Centre Boundary, Primary Shopping Frontage & Proposed Primary Shopping Area



Current defined Town Centre Boundary

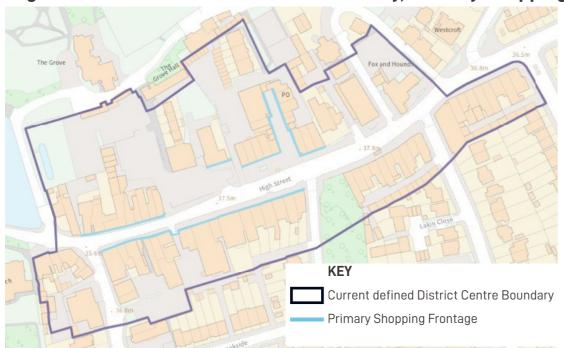
Recommended Primary Shopping Area

Sutton Grammar School for Boys

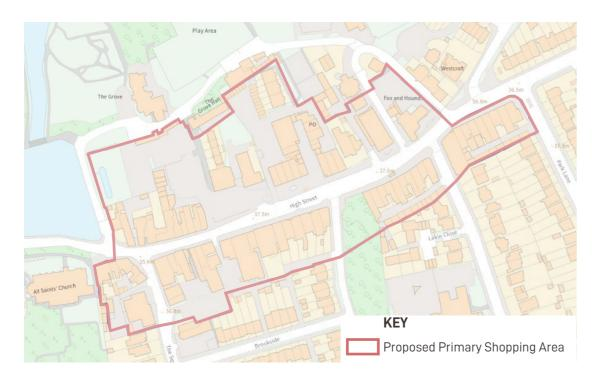


Carshalton District Centre

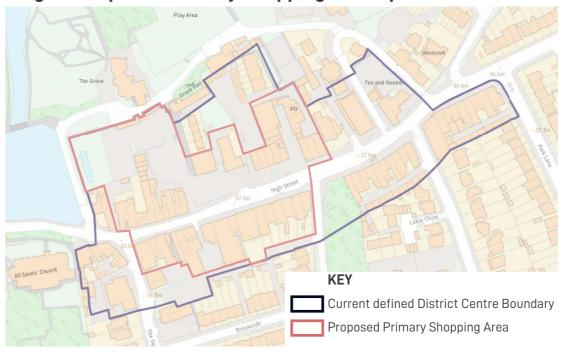
Figure D.2: Defined District Centre Boundary, Primary Shopping Frontage & Proposed Primary Shopping Area Options



Current defined District Centre Boundary



Recommended Primary Shopping Area option 2



Recommended Primary Shopping Area option 1

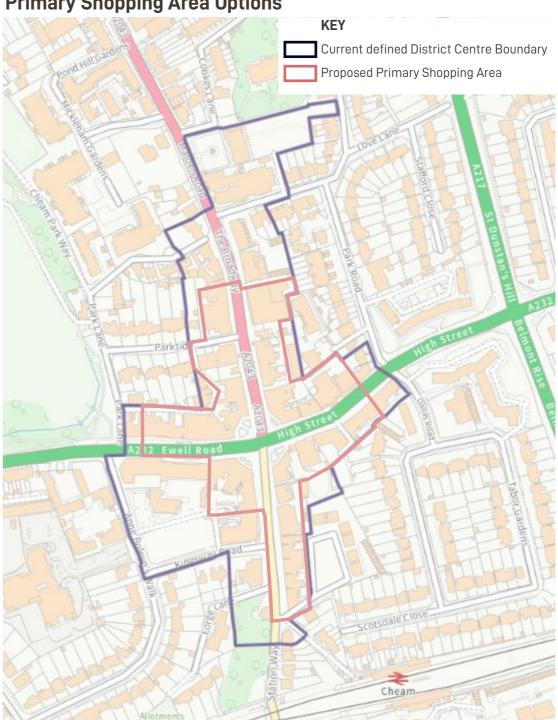


Cheam District Centre

Figure D.3: Defined District Centre Boundary, Primary Shopping Frontage & Proposed Primary Shopping Area Options



Current defined District Centre Boundary



Recommended Primary Shopping Area option 1

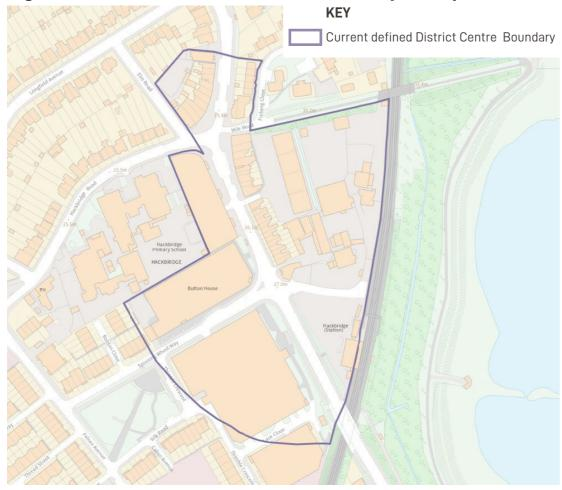


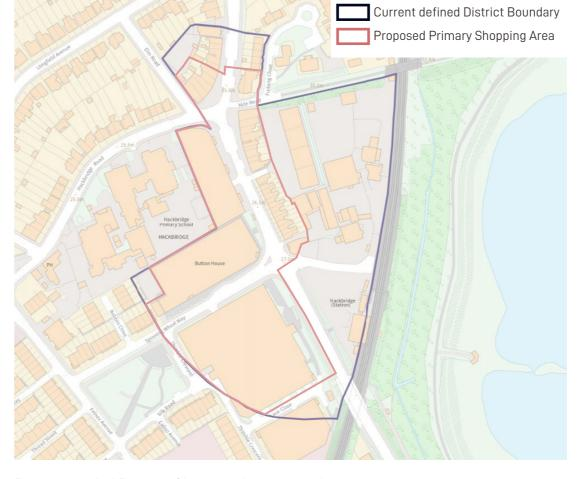
Recommended Primary Shopping Area option 2



Hackbridge District Centre

Figure D.4: Defined District Centre Boundary & Proposed Primary Shopping Area Options

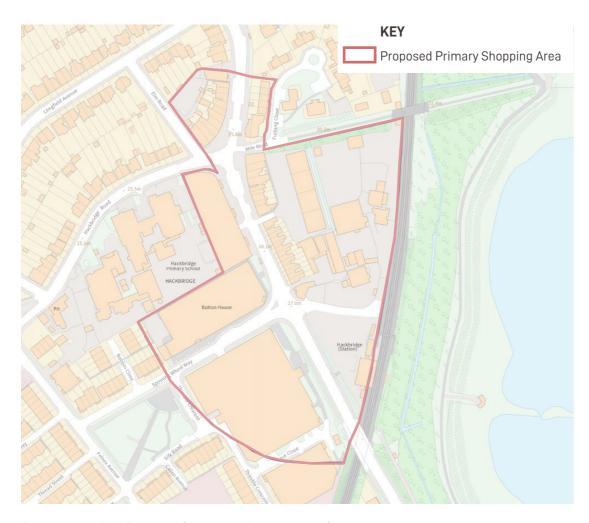




KEY

Current defined District Centre Boundary

Recommended Primary Shopping Area option 1

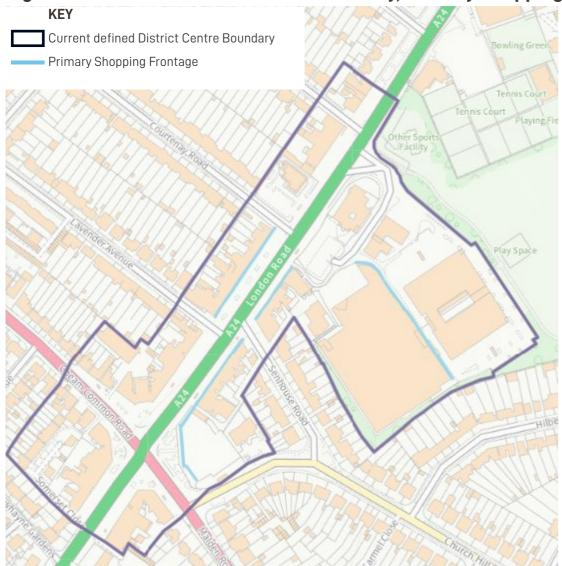


Recommended Primary Shopping Area option 2

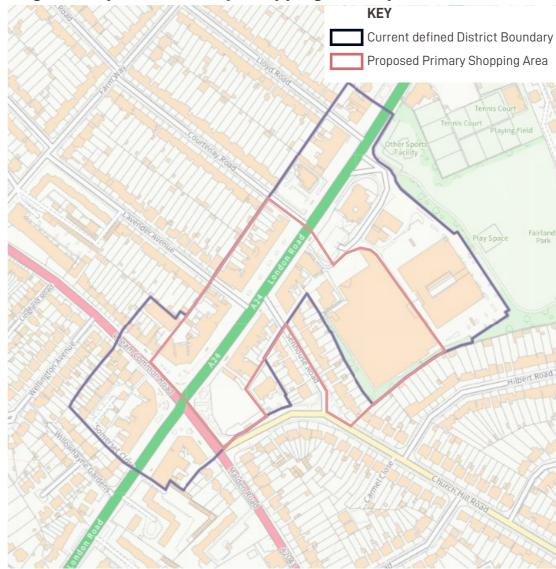


North Cheam District Centre

Figure D.5: Defined District Centre Boundary, Primary Shopping Frontage & Proposed Primary Shopping Area Options



Current defined District Centre Boundary



Recommended Primary Shopping Area option 1

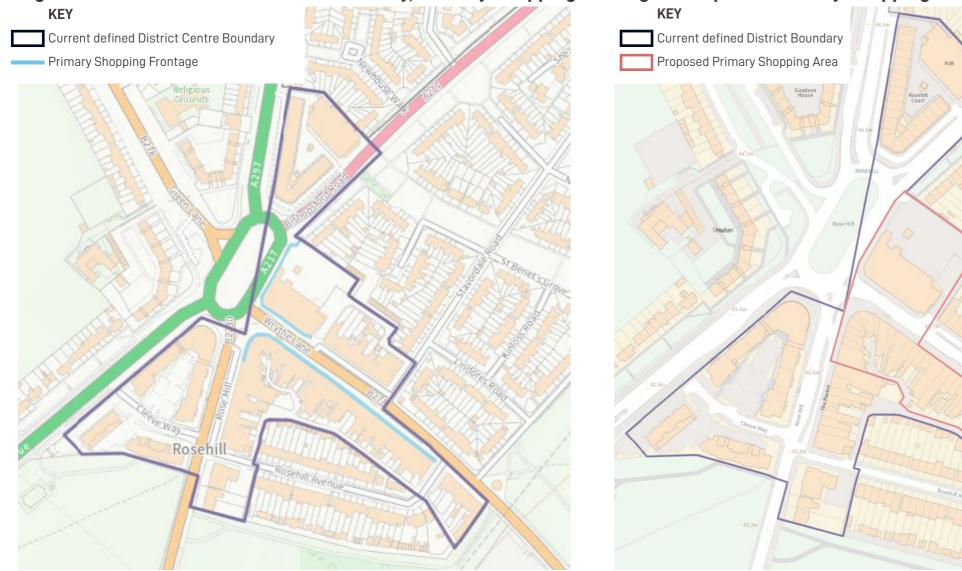


Recommended Primary Shopping Area option 2



Rosehill District Centre

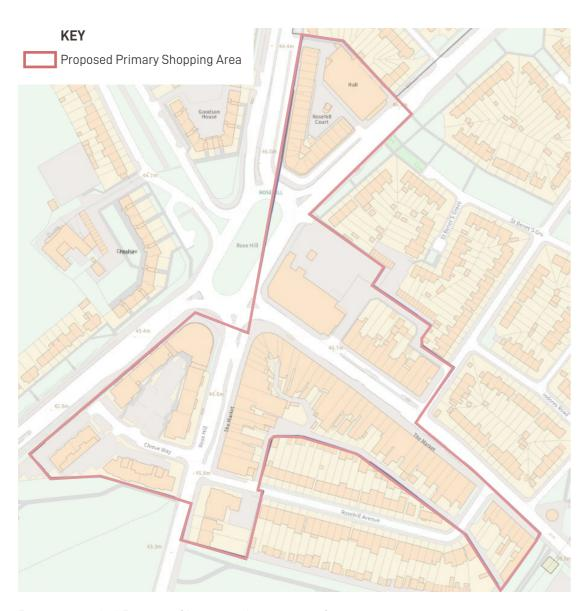
Figure D.6: Defined District Centre Boundary, Primary Shopping Frontage & Proposed Primary Shopping Area Options



Current defined District Centre Boundary

Recommended Primary Shopping Area option 1



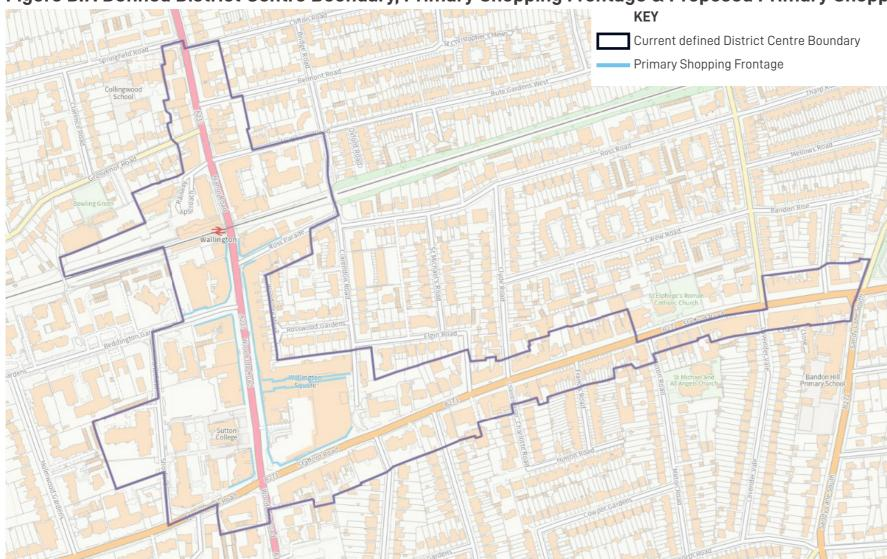


Recommended Primary Shopping Area option 2



Wallington District Centre

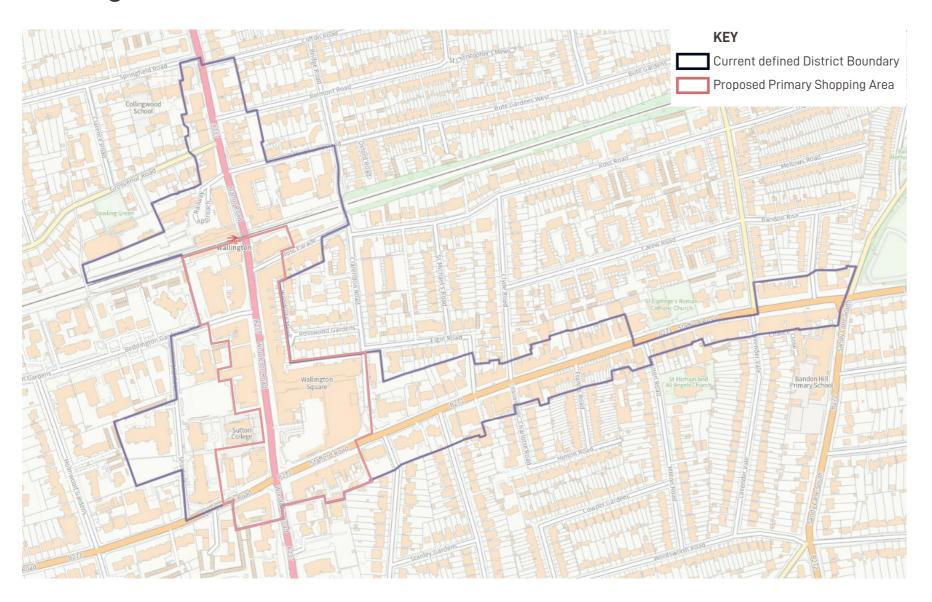
Figure D.7: Defined District Centre Boundary, Primary Shopping Frontage & Proposed Primary Shopping Area Options



Current defined District Centre Boundary



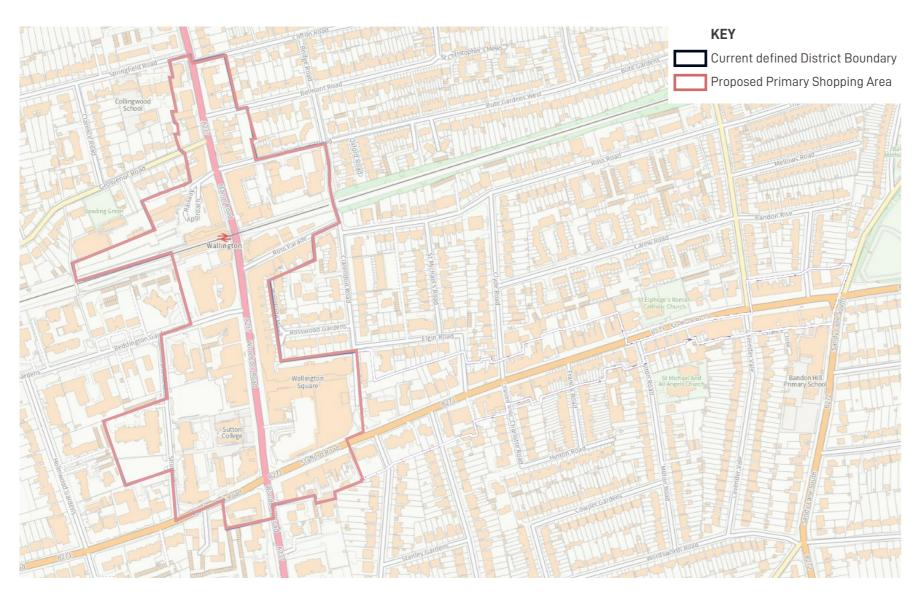
Wallington District Centre



Recommended Primary Shopping Area option 1



Wallington District Centre

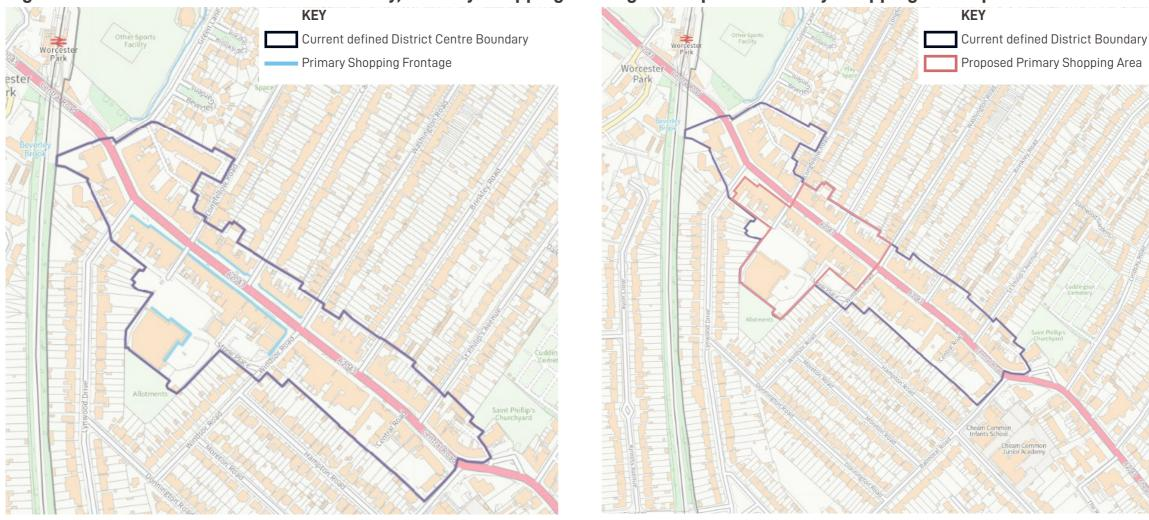


Recommended Primary Shopping Area option 2



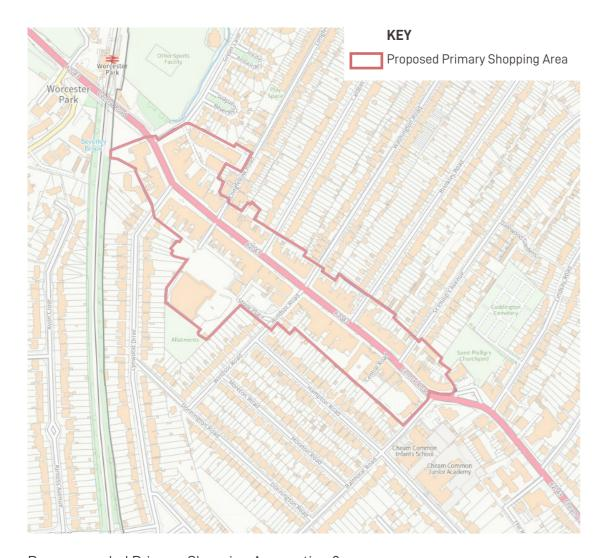
Worcester Park District Centre

Figure D.8: Defined District Centre Boundary, Primary Shopping Frontage & Proposed Primary Shopping Area Options



Current defined District Centre Boundary

Recommended Primary Shopping Area option 1



Recommended Primary Shopping Area option 2



This page has been left intentionally blank

Dr Steve Norris National Head of Planning, Regeneration + Infrastructure +44(0)20 7198 2242 snorris@lsh.co.uk lsh.co.uk lshinvestmentsales.co.uk

© Lambert Smith Hampton 2023

Details of Lambert Smith Hampton (LSH) can be viewed on our website www.lsh.co.uk

This document is for general informative purposes only. The information in it is believed to be correct, but no express or implied representation or warranty is made by LSH as to its accuracy or completeness, and the opinions in it constitute our judgement as of this date but are subject to change. Reliance should not be placed upon the information, forecasts and opinions for any purpose and no responsibility or liability, whether in negligence or otherwise, is accepted by LSH or by any of its directors, officers, employees, agents or representatives for any loss arising from any use of this document. All rights reserved. No part of this document may be transmitted or reproduced in any material form by any means, electronic, recording, mechanical, photocopying or otherwise, or stored in any information storage or retrieval system of any nature, without the prior written permission of the copyright holder, except in accordance with the provisions of the Copyright Designs and Patents Act 1988. Warning: the doing of an unauthorised act in relation to a copyright work may result in both a civil claim for damages and criminal prosecution.